

Major Road: CORDOVA BAY RD
Minor Road: SAYWARD HILL CRES

Municipality: District of Saanich

File Name: Cordova Bay Rd and Sayward Hill Cres - November 2023.xlsx

**Location #**: TIN001707 **Count ID**: 2023058

Date: November 9, 2023

Day-of-week: Thursday

Intersection Type: 3-leg
Signalized: No

Weather: Cloudy, rain in afternoon, 8°

Vehicle Classification: Car, Trucks, Pedestrian, Bikes

Time of Day	Start	End	Duration
AM	07:30	09:30	02:00
MD	-	-	-
PM	14:00	18:00	04:00
Total	07:30	18:00	06:00

#### **Notes**

#### Comments

Thu Nov 9, 2023 Full Length (7:30 AM-9:30 AM, 2 PM-6 PM) All Classes (Motorcycles, Lights, Single-Unit Trucks, Articulated Trucks, Buses, Pedestrians, Bicycles on Road, Bicycles on Crosswalk)

All Movements

ID: 1133557, Location: 48.531352, -123.379274,

Site Code: TIN001707



# **McElhanney**

Leg	Cordova	Bay Rd			Cordova	Bay	Rd		Sayward	Hill Cres	cen	t		No Access Sidewalk O	nly	
Direction	Eastbou	nd			Westbou				Northbo	ınd				Southbound	-	
Time	Т	R	U	App Ped*	Т	U	Арр	Ped*	L	R	U	Арр	Ped*	Арр	Ped*	Int
2023-11-09 7:30AM	10	2	0	<b>12</b> 0	1	0	1	0	1	1	0	2	1	0	0	15
7:45AM	15	2	0	<b>17</b> 0	5	0	5	2	1	1	0	2	1	0	0	24
Hourly Total	25	4	0	<b>29</b> 0	6	0	6	2	2	2	0	4	2	0	0	39
8:00AM	16	3	0	<b>19</b> 0	3	0	3	0	2	3	0	5	2	0	0	27
8:15AM	26	2	0	<b>28</b> 0	7	0	7	0	2	3	0	5	0	0	0	40
8:30AM	42	2	0	<b>44</b> 0	7	0	7	0	0	3	0	3	0	0	0	54
8:45AM	21	5	0	<b>26</b> 0	7	0	7	0	9	0	0	9	2	0	0	42
Hourly Total	105	12	0	<b>117</b> 0	24	0	24	0	13	9	0	22	4	0	0	163
9:00AM	26	0	0	<b>26</b> 0	5	0	5	0	1	2	0	3	0	0	0	34
9:15AM	20	3	0	<b>23</b> 0	4	0	4	0	2	3	0	5	0	0	0	32
Hourly Total	46	3	0	<b>49</b> 0	9	0	9	0	3	5	0	8	0	0	0	66
2:00PM	15	2	0	<b>17</b> 0	6	0	6	0	1	0	0	1	2	0	0	24
2:15PM	25	4	0	<b>29</b> 0	5	0	5	0	0	1	0	1	1	0	0	35
2:30PM	27	6	0	<b>33</b> 0	10	0	10	0	3	2	0	5	8	0	0	48
2:45PM	_	5	0	<b>19</b> 0		0	15	0	2	1	0	3	2	0	0	37
Hourly Total	81	17	0	<b>98</b> 0		0	36	0	6	4	0	10	13	0	0	
3:00PM		7	0	<b>29</b> 0	16	0	16	0	2	1	0	3	0	0	0	48
3:15PM	19	7	0	<b>26</b> 0	9	0	9	0	0	2	0	2	0	0	0	37
3:30PM	21	4	0	<b>25</b> 0	7	0	7	0	2	0	0	2	0	0	0	34
3:45PM		6	0	<b>20</b> 0	8	0	8	0	1	0	0	1	0	0	0	29
Hourly Total	76	24	0	<b>100</b> 0		0	40	0	5	3	0	8	0	0	0	148
4:00PM	13	4	0	<b>17</b> 0	10	0	10	0	3	0	0	3	0	0	0	30
4:15PM	9	3	0	<b>12</b> 0		0	9	0	1	1	0	2	0	0	0	23
4:30PM	17	1	0	<b>18</b> 0		0	16	0	0	2	0	2	0	0	0	36
4:45PM	19	1	0	<b>20</b> 0		0	15	0	0	0	0	0	0	0	0	35
Hourly Total	58	9	0	<b>67</b> 0		0	50	0	4	3	0	7	0	0	0	124
5:00PM	15	5	0	<b>20</b> 0	16	0	16	0	1	2	0	3	0	0	0	39
5:15PM		3	0	<b>19</b> 0	5	0	5	0	0	1	0	1	0	0	0	
5:30PM		1	0	<b>16</b> 0		0	4	0	0	0	0	0	0	0	0	
5:45PM		1	0	<b>20</b> 0		0	5	0	0	0	0	0	0	0	0	25
Hourly Total		10	0	<b>75</b> 0		0	30	0		3	0	4	0	0	0	
Total		79	0	<b>535</b> 0		0	195	2	34	29	0	63	19	0	0	793
% Approach	_	14.8%			100%		-	-	54.0%	46.0% (		-	-	-	-	-
% Total		10.0%			24.6%			-	4.3%		)%	7.9%	-	0%	-	-
Motorcycles		0	0	1 -	0	0	0	-	0	0	0	0	-	0		1
% Motorcycles	0.2%	0%		0.2% -	0%		0%		0%	0% 0		0%	-	-		0.1%
Lights		76	0	524 -	181	0	181		32	29	0	61	-	0		766
% Lights		96.2%			92.8%		92.8%		94.1%	100% 0		96.8%	-	-		96.6%
Single-Unit Trucks	0.9%	0%	0	0.7% -	1.50/		1.5%		2.9%	0 0% 0	0	1 00/	-	0		1.0%
% Single-Unit Trucks	<u> </u>				1.5%							1.6%	-	-		
Articulated Trucks % Articulated Trucks	0%	0%	0	0 -	0%	0	0%		0%	0 0% 0	0	0%	-	0		0 0%
% Articulated Trucks Buses	<u> </u>		0%	2 -		0%	8		0%	0% (		0%	-	0		10%
% Buses		0%		0.4% -	4.1%		4.1%		0%	0% 0		0%	-			1.3%
Bicycles on Road	0.4%	3		4 -		0%	4.1%		1		0	1		0		1.5%
% Bicycles on Road	0.2%	3.8%		0.7% -	1.5%		1.5%		2.9%	0% 0		1.6%		-		1.0%
Pedestrians	0.2%		-	- 0		-	1.5%	2	2.9%	- 0%		1.0%	19	<del>-</del>	0	1.070
% Pedestrians					-	_		100%	-		-		100%	-	-	_
Bicycles on Crosswalk	_		_	- 0	-	_		0	-		_		0		0	
Dicycles on Crosswark				. 0				0			_		U	-	- 0	

Leg	Cordova Ba		Cordova	Bay	Rd		Sayward Hil	l Cre	scent			No Access Sidewalk Onl				
Direction	Eastbound				Westbou	nd			Northbound					Southbound		
Time	T	R	U	<b>App</b> Ped*	T	U	App	Ped*	L	R	U	App	Ped*	Арр	Ped*	Int
% Bicycles on Crosswalk	-	-	-		-	-	-	0%	-	-	-	-	0%	-	-	-

<sup>\*</sup>Pedestrians and Bicycles on Crosswalk. L: Left, R: Right, T: Thru, U: U-Turn

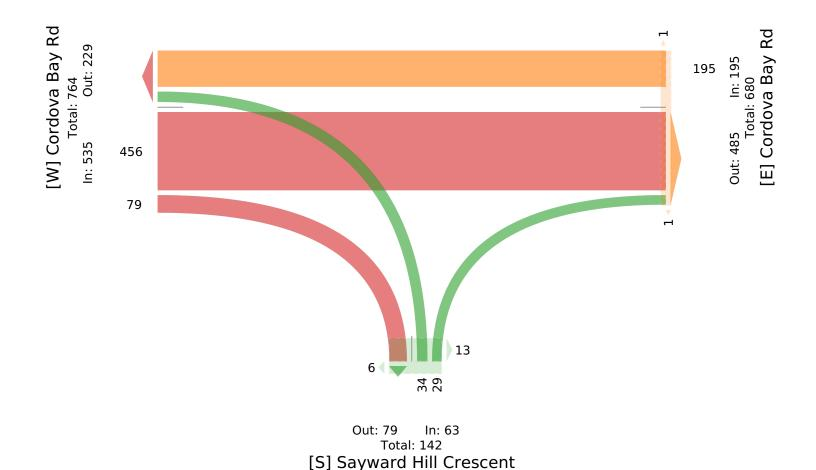
Thu Nov 9, 2023 Full Length (7:30 AM-9:30 AM, 2 PM-6 PM) All Classes (Motorcycles, Lights, Single-Unit Trucks, Articulated Trucks, Buses, Pedestrians, Bicycles on Road, Bicycles on Crosswalk) All Movements

ID: 1133557, Location: 48.531352, -123.379274,

Site Code: TIN001707



## McElhanney



Thu Nov 9, 2023 AM Peak (8:15 AM - 9:15 AM) All Classes (Motorcycles, Lights, Single-Unit Trucks, Articulated Trucks, Buses, Pedestrians, Bicycles on Road, Bicycles on Crosswalk)

All Movements

ID: 1133557, Location: 48.531352, -123.379274,

Site Code: TIN001707



# McElhanney

Leg	Cordova	Bay Rd				Cordova	Bay	Rd		Sayward	Hill Cre	escen	ıt		No Access Sidewalk	Only	
Direction	Eastbour	nd				Westbou	ınd			Northbou	ınd				Southbound		
Time	Т	R	U	App	Ped*	Т	U	Арр	Ped*	L	R	U	App	Ped*	App	Ped*	Int
2023-11-09 8:15AM	26	2	0	28	0	7	0	7	0	2	3	0	5	0	0	0	40
8:30AM	42	2	0	44	0	7	0	7	0	0	3	0	3	0	0	0	54
8:45AM	21	5	0	26	0	7	0	7	0	9	0	0	9	2	0	0	42
9:00AM	26	0	0	26	0	5	0	5	0	1	2	0	3	0	0	0	34
Total	115	9	0	124	0	26	0	26	0	12	8	0	20	2	0	0	170
% Approach	92.7%	7.3%	0%	-	-	100%	0%	-	-	60.0%	40.0%	0%	-	-	-	-	-
% Total	67.6%	5.3%	0%	72.9%	-	15.3%	0%	15.3%	-	7.1%	4.7%	0%	11.8%	-	0%	-	-
PHF	0.679	0.400	-	0.709	-	0.929	-	0.929	-	0.344	0.667	-	0.594	-	-	-	0.788
Motorcycles	0	0	0	0	-	0	0	0	-	0	0	0	0	-	0	-	0
% Motorcycles	0%	0%	0%	0%	-	0%	0%	0%	-	0%	0%	0%	0%	-	-	-	0%
Lights	112	8	0	120	-	25	0	25	-	11	8	0	19	-	0	-	164
% Lights	97.4%	88.9%	0%	96.8%	-	96.2%	0%	96.2%	-	91.7%	100%	0%	95.0%	-	-	-	96.5%
Single-Unit Trucks	1	0	0	1	-	0	0	0	-	0	0	0	0	-	0	-	1
% Single-Unit Trucks	0.9%	0%	0%	0.8%	-	0%	0%	0%	-	0%	0%	0%	0%	-	-	-	0.6%
Articulated Trucks	0	0	0	0	-	0	0	0	-	0	0	0	0	-	0	-	0
% Articulated Trucks	0%	0%	0%	0%	-	0%	0%	0%	-	0%	0%	0%	0%	-	-	-	0%
Buses	1	0	0	1	-	1	0	1	-	0	0	0	0	-	0	-	2
% Buses	0.9%	0%	0%	0.8%	-	3.8%	0%	3.8%	-	0%	0%	0%	0%	-	-	-	1.2%
Bicycles on Road	1	1	0	2	-	0	0	0	-	1	0	0	1	-	0	-	3
% Bicycles on Road	0.9%	11.1%	0%	1.6%	-	0%	0%	0%	-	8.3%	0%	0%	5.0%	-	-	-	1.8%
Pedestrians	-	-	-	-	0	-	-	-	0	-	-	-	-	2	-	0	
% Pedestrians	-	-	-	-	-	-	-	-	-	-	-	-	-	100%	-	-	-
Bicycles on Crosswalk	-	-	-	-	0		-	-	0	-	-	-	-	0	-	0	
% Bicycles on Crosswalk	-	-	-	-	-	-	-	-	-	-	-	-	-	0%	-	-	-

<sup>\*</sup>Pedestrians and Bicycles on Crosswalk. L: Left, R: Right, T: Thru, U: U-Turn

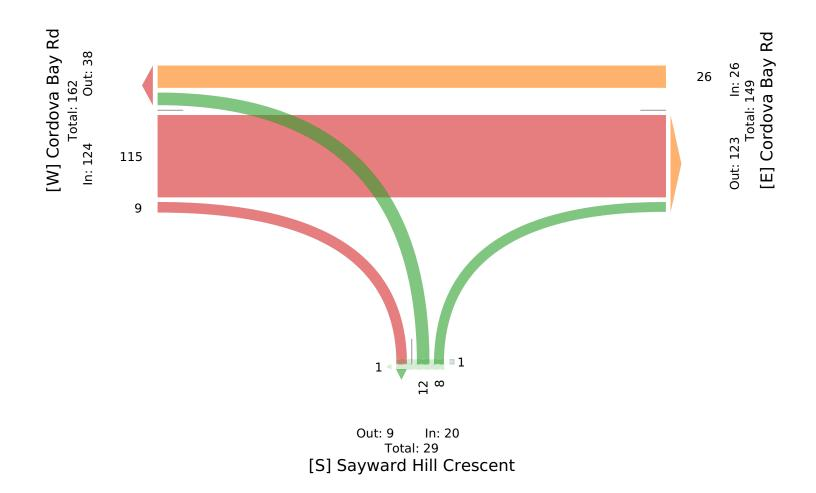
Thu Nov 9, 2023 AM Peak (8:15 AM - 9:15 AM) All Classes (Motorcycles, Lights, Single-Unit Trucks, Articulated Trucks, Buses, Pedestrians, Bicycles on Road, Bicycles on Crosswalk) All Movements

ID: 1133557, Location: 48.531352, -123.379274,

Site Code: TIN001707



## McElhanney



Thu Nov 9, 2023 PM Peak (2:30 PM - 3:30 PM) - Overall Peak Hour All Classes (Motorcycles, Lights, Single-Unit Trucks, Articulated Trucks, Buses, Pedestrians, Bicycles on Road, Bicycles on Crosswalk)

All Movements

ID: 1133557, Location: 48.531352, -123.379274,

Site Code: TIN001707



# McElhanney

Leg	Cordova	a Bay Rd	l			Cordova	Bay	Rd		Sayward		escen	t		No Access Sidewalk C	Only	
Direction	Eastbou	nd				Westbou	ınd			Northbo	und				Southbound		
Time	T	R	U	App	Ped*	T	U	App	Ped*	L	R	U	App	Ped*	Арр	Ped*	Int
2023-11-09 2:30PM	27	6	0	33	0	10	0	10	0	3	2	0	5	8	0	0	4
2:45PM	14	5	0	19	0	15	0	15	0	2	1	0	3	2	0	0	3'
3:00PM	22	7	0	29	0	16	0	16	0	2	1	0	3	0	0	0	4
3:15PM	19	7	0	26	0	9	0	9	0	0	2	0	2	0	0	0	3
Total	82	25	0	107	0	50	0	50	0	7	6	0	13	10	0	0	17
% Approach	76.6%	23.4%	0%	-	-	100%	0%	-	-	53.8%	46.2%	0%	-	-	-	-	
% Total	48.2%	14.7%	0%	62.9%	-	29.4%	0%	29.4%	-	4.1%	3.5%	0%	7.6%	-	0%	-	
PHF	0.759	0.857	-	0.803	-	0.781	-	0.781	-	0.583	0.750	-	0.650	-	-	-	0.88
Motorcycles	0	0	0	0	-	0	0	0	-	0	0	0	0	-	0	-	
% Motorcycles	0%	0%	0%	0%	-	0%	0%	0%	-	0%	0%	0%	0%	-	-	-	09
Lights	80	24	0	104	-	46	0	46	-	6	6	0	12	-	0	-	16
% Lights	97.6%	96.0%	0%	97.2%	-	92.0%	0%	92.0%	-	85.7%	100%	0%	92.3%	-	-	-	95.39
Single-Unit Trucks	2	0	0	2	-	2	0	2	-	1	0	0	1	-	0	-	
% Single-Unit Trucks	2.4%	0%	0%	1.9%	-	4.0%	0%	4.0%	-	14.3%	0%	0%	7.7%	-	-	-	2.99
Articulated Trucks	0	0	0	0	-	0	0	0	-	0	0	0	0	-	0	-	
% Articulated Trucks	0%	0%	0%	0%	-	0%	0%	0%	-	0%	0%	0%	0%	-	-	-	09
Buses	0	0	0	0	-	2	0	2	-	0	0	0	0	-	0	-	
% Buses	0%	0%	0%	0%	-	4.0%	0%	4.0%	-	0%	0%	0%	0%	-	-	-	1.29
Bicycles on Road	. 0	1	0	1	-	0	0	0	-	0	0	0	0	-	0	-	
% Bicycles on Road	0%	4.0%	0%	0.9%	-	0%	0%	0%	-	0%	0%	0%	0%	-	-	-	0.69
Pedestrians	-	-	-	-	0	-	-	-	0	-	-	-	-	10	-	0	
% Pedestrians	-	-	-	-	-	-	-	-	-	-	-	-	-	100%	-	-	
Bicycles on Crosswalk	-	-	-	-	0	-	-	-	0	-	-	-	-	0	-	0	
% Bicycles on Crosswalk	-	-	-	_	-	-	-	-	-	-	-	-	-	0%	-	-	

<sup>\*</sup>Pedestrians and Bicycles on Crosswalk. L: Left, R: Right, T: Thru, U: U-Turn

Thu Nov 9, 2023

PM Peak (2:30 PM - 3:30 PM) - Overall Peak Hour All Classes (Motorcycles, Lights, Single-Unit Trucks, Articulated Trucks, Buses, Pedestrians, Bicycles on Road, Bicycles on Crosswalk) All Movements

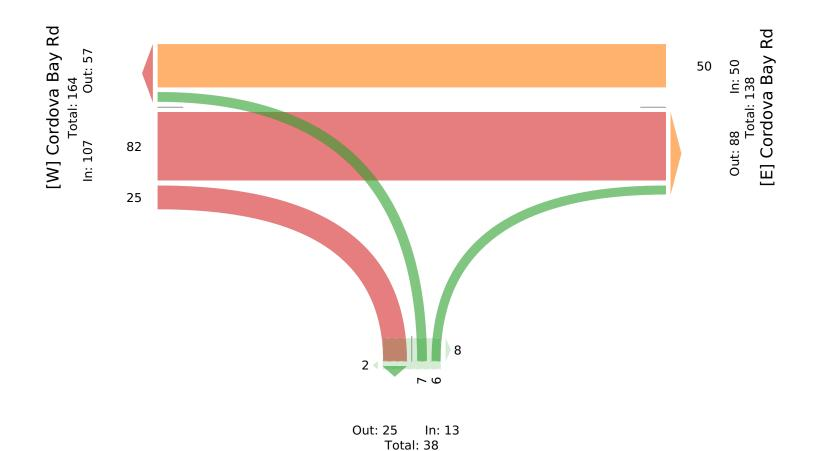
ID: 1133557, Location: 48.531352, -123.379274,

Site Code: TIN001707



## McElhanney

Provided by: McElhanney Kamloops 710 Laval Crescent, Kamloops, BC, V2C5P3, CA



[S] Sayward Hill Crescent